

Restoring the Bronx River World Toilet Summit November 18, 2019



Topics to cover today:


- Geography of the river
- Modern history of the river
- Formation of the Bronx River Alliance
- River restoration projects
- Development of Bronx River Greenway
- Education & Recreation along the river



Bronx River 23 mile long







Lenape People – Aquehung ("River of High Bluffs")




Bronx River - West Farms 1890





CLEANING THE RIVER PREPARATORY TO DEVELOPMENT SHOWN BELOW





SAME VIEW AFTER IMPROVEMENT







1970s: A River in Distress





Bronx River Restoration, 1974, West Farms



In the 1990's, 60 community organizations, public agencies and businesses committed to reclaiming the river and improving access to it throughout the Bronx.

Bronx River Alliance, 2001



The Bronx River Alliance serves as a coordinated voice for the river and works in harmonious partnership to protect, improve and restore the Bronx River corridor so that it can be a healthy ecological, recreational, educational and economic resource for the communities through which the river flows.



Uniting for Action





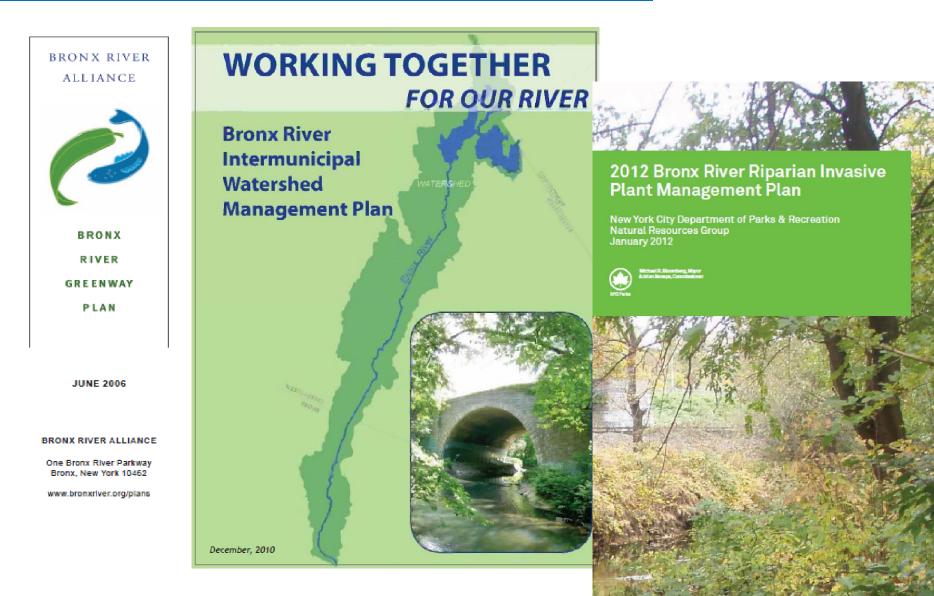
WCS-NOAA Jose E. Serrano Lower Bronx River Partnership

- \$15 million +
- ~14 years (2000 2014)
- Resulted in over 70 habitat restoration & environmental education projects
 - **Partners:** Banana Kelly High School, Bronx Council for Environmental Quality, Bronx River Alliance, Bronx River Art Center, City Parks Foundation, Friends of Brook Park, Gaia Institute, GrowNYC, Highbridge Community Life Center, Hudson River Foundation, Lehman College, Natural Resources Group, NYC Parks, The New York Botanical Garden, New York City Audubon, New York Restoration Project, Phipps CDC, The Point Community Development Corporation, Rocking the Boat, Sustainable South Bronx, Wildlife Conservation Society, Youth Ministries for Peace and Justice



Jose the Beaver

We've Got Big Plans!




Bronx River Clean-ups

Ongoing: Riparian Restoration



2005: Bronx River Forest Floodplain

2015: Fish Ladder



2017 - 2019: Fish Stocking



2004 - Present: Oyster Reintroduction



Ongoing: Community Stewardship



A Continuous Series of Parks & Trails




2007: Hunts Point Riverside Park





2009: Concrete Plant Park











2013: Starlight Park

chartes R Berenguer Ur cherengu@gmail.com

2019: Bronx River House

Outdoor Recreation

Outdoor Recreation







NATIONAL WATER TRAILS SYSTEM

WE'VE MADE SO MUCH PROGRESS!

Education 18,000+ students engaged and 3,500+ teachers supported in hands-on learning on the river	Paddling 22,000+ adventures on our National Water Trail	New Parks 22 acres of waterfront parkland created in the South Bronx	Resources \$230 million for river restoration and greenway development
Clean-ups	Native Fish	Restoration	Stewardship
320+	12,000	110,000+	18,500+
Tons of garbage removed, along with 90 cars & motorcycles, and 7,000+ tires	Native fish stocked 1 fish passage opened	Native trees, shrubs, and other plants replaced invasive plants	Volunteers have dedicated 110,000+ hours to the Bronx River

Find us at:

www.bronxriver.org

www.facebook.com/BronxRiver

www.twitter.com/BxRiverAlliance



ember Too

